Municipality of Cassano d'Adda (Province of Milano)

Survey n°

001

Date

21/05/2017

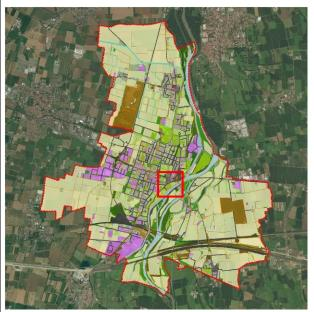
Researcher

Silvia Ronchi

Name of the area

Area 1

#### TERRITORIAL FRAMEWORK



Land use / Land Cover Scale 1:35.000



Ortofoto Scale 1:2.000



Photos

Address	Via verdi, area Belvedere
Area (ha)	1.7 ha

AREA CHARACTERISTICS		
	Land Use / Land Cover	
Land Use / Land Cover	Anthropic areas:  Degraded non-vegetated areas  Urban Green areas  Sports and leisure facilities	
	Agricultural areas:  Arable land  Permanent crops	
	Natural and semi-natural areas  Broad-leaved forest Coniferous forest Scrub and or herbaceous vegetation	
	Water bodies  ☐ Artificial water courses  ☐ Water courses ☐ Lack of Water courses	
	Other:	
	Territorial context urban periurban rural	
	Vegetation density	
S	Urban facilities. urban furniture and accessibility services	
Recreation facilities	Playground for kids Area for senior activities Sport facilities	
ı faci	Enclosure Dog park Kiosk	
ation	Drinking fountain Lighting Waste basket	
crea	Bike rank Bench	
Re	Others:	
TOTAL VALUE:0.9/1		
Weakne Poo	esses r perception of the area	

Low accessibility (lack of parking area, limited time access, ...)

Municipality of Cassano d'Adda (Province of Milano)

Survey n°

002

Date

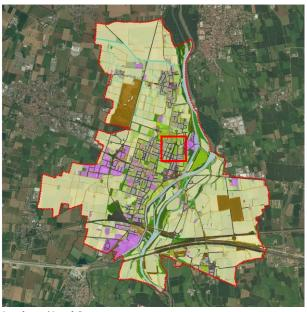
18/06/2017

Researcher

Silvia Ronchi

Area name

Area 2



Land use / Land Cover Scale 1:35.000



Ortofoto Scale 1:2.000









Address	Via Mazzini. via d'Adda. via Leopardi. Parco dei pinguini
Area (ha)	1.54 ha

AREA CHARACTERISTICS		
	Land Use / Land Cover	
	Anthropic areas:  Degraded non-vegetated areas  Sports and leisure facilities	Urban Green areas
l Cover	Agricultural areas: Arable land	Permanent crops
	Natural and semi-natural areas  Broad-leaved forest	Coniferous forest
Lan	Mixed forest	Scrub and or herbaceous vegetation
Land Use / Land Cover	Water bodies  ☐ Artificial water courses  ☐ Water courses	Lack of Water courses
	Other: \[	_
	Territorial context urban periurban rura	1
	<b>Vegetation density</b> ☐ < 30% ☐ 30-50% ☐ 50-8	80% > 80%
S	Urban facilities. urban furnitur	e and accessibility services
Recreation facilities	Playground for kids Area	for senior activities Sport facilities
ı faci	Enclosure Dog	park Kiosk
ation	<u> </u>	ting Waste basket
ecre	Bike rank Ben	ch
ž	Others:	
TOTAL VALUE:1/1		
Weakne Poo	esses r urban furniture (lack of bike rank	, baskets, lighting)

Municipality of Cassano d'Adda (Province of Milano) 003

Survey n°

Data

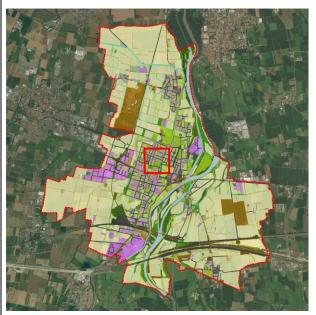
18/06/2017

Researcher

Silvia Ronchi

Area name

Area 3



Land use / Land Cover Scale 1:35.000



OrtofotoScale 1:2.000



Address Avenue Europa Area (ha) 0.65 ha



Area characteristics		
	Land Use / Land Cover	
Land Use / Land Cover	Anthropic areas:  Degraded non-vegetated areas  Urban Green areas  Sports and leisure facilities	
	Agricultural areas:  Arable land Permanent crops	
	Natural and semi-natural areas  Broad-leaved forest  Coniferous forest	
/Lar	Mixed forest Scrub and or herbaceous vegetation	
nd Use	Water bodies  Artificial water courses	
La	☐ Water courses ☐ Lack of Water courses	
	Other:	
S	Unhan facilities, unhan furniture and aggregibility conviges	
Recreation facilities	Playground for kids Area for senior activities Sport facilities	
on fac	☐ Enclosure ☐ Dog park ☐ Kiosk	
reation	Drinking fountain Lighting Waste basket	
Reci	Bike rank Bench	
Others:		
Total value: 0.8/1		
Weaknesses Poor urban furniture (lack of bike rank, baskets, lighting)		
<ul> <li>Closeness to traffic urban road (avenue Europa)</li> <li>Lack of vegetated green belt for limiting the infrastructural impact</li> </ul>		

Municipality of Cassano d'Adda (Province of Milano)

Survey n°

004

Date

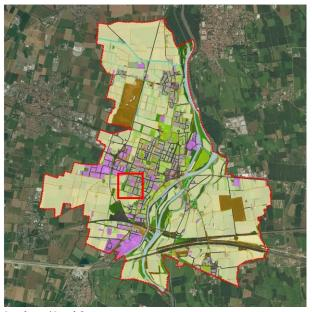
18/06/2017

Researcher

Silvia Ronchi

Area name

Area 4




Land use / Land Cover Scale 1:35.000



Ortofoto Scale 1:2.000







AREA CHARACTERISTICS		
Land Use / Land Cover	Land Use / Land Cover  Anthropic areas:  Degraded non-vegetated areas  Urba	n Green areas
	Sports and leisure facilities	in Green areas
	Agricultural areas:  Arable land  Perm	nanent crops
		erous forest o and or herbaceous vegetation
	Water bodies Artificial water courses	of Water courses
	Other: Territorial context	
	urban periurban rural	
	Vegetation density           <30%	
Se	Urban facilities. urban furniture and accessibili	ty services
cilitie	Playground for kids Area for senior activi	<u> </u>
on fa	Enclosure Dog park	Kiosk
Recreation facilities	☐ Drinking fountain ☐ Lighting ☐ Bike rank ☐ Bench	Waste basket
	Others:	
TOTAL VALUE: 0.7/1		
	nesses oor urban furniture (lack of bike rank, baskets, lighting mited accessibility (locked-lot)	(3)

Municipality of Cassano d'Adda (Province of Milano) 005

Survey n°

Date

18/06/2017

Researcher

Silvia Ronchi

Area name

Area 5

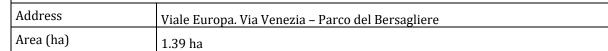


Land use / Land Cover Scale 1:35.000



Ortofoto Scale 1:2.000





AREA CHARACTERISTICS		
	Land Use / Land Cover Anthropic areas:	
	Degraded non-vegetated areas	Urban Green areas
	Sports and leisure facilities	
1 Cover	Agricultural areas:  Arable land	Permanent crops
	Natural and semi-natural areas  Broad-leaved forest	Coniferous forest
Lan	Mixed forest	Scrub and or herbaceous vegetation
Land Use / Land Cover	Water bodies Artificial water courses Water courses	Lack of Water courses
	Other:	
	Territorial context urban periurban rural	
	Vegetation density	30%
S	Urban facilities. urban furniture and access	sibility services
litie	Playground for kids Area for senior a	ctivities Sport facilities
faci	☐ Enclosure ☐ Dog park	Kiosk
ıtion	Drinking fountain Lighting	Waste basket
Recreation facilities	Bike rank Bench	
	Others:	
TOTAL VALUE: 0.8/1		
Weaknesses  Poor urban furniture (lack of hike rank baskets lighting)		
Closeness to traffic urban road (avenue Europa)		
<ul> <li>Lack of vegetated green belt for limiting the infrastructure impact</li> </ul>		

Municipality of Cassano d'Adda (Province of Milano)

Survey n°

006

Date

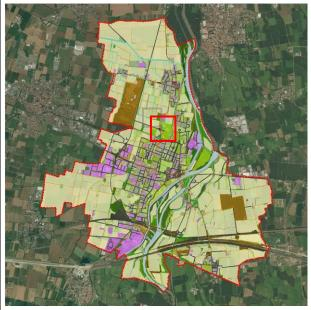
18/06/2017

Researcher

Silvia Ronchi

Area name

Area 6




Land use / Land Cover Scale 1:35.000



Ortofoto Scale 1:2.500







AREA CHARACTERISTICS		
	Land Use / Land Cover  Anthropic areas:  Degraded non-vegetated areas	Urban Green areas
	Sports and leisure facilities  Agricultural areas:	
_	Arable land	Permanent crops
Land Use / Land Cover	Natural and semi-natural areas ☐ Broad-leaved forest ☐ Mixed forest	☐ Coniferous forest ☐ Scrub and or herbaceous vegetation
	Water bodies  ☐ Artificial water courses ☐ Water courses  Other: ☐	Lack of Water courses
	Territorial context	
	urban	> 80%
S	Urban facilities. urban furniture and a	ccessibility services
ilitie	Playground for kids Area for ser	nior activities Sport facilities
n fac	Enclosure Dog park	Kiosk
Recreation facilities	Drinking fountain Lighting  Bike rank  Bench	Waste basket
	Others:	
TOTAL VALUE: 1/1		
<b>Weakn</b> ■ Dec	esses entralized position compared to the center	·

Municipality of Cassano d'Adda (Province of Milano) 007

Survey n°

Date

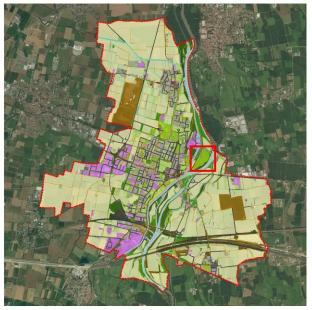
18/06/2017

Researcher

Silvia Ronchi

Area name

Area 7



Land use / Land Cover Scale 1:35.000



Ortofoto Scale 1:3.000



Address Isola Borromeo Area (ha) 10.58 ha



AREA CHARACTERISTICS		
	Land Use / Land Cover	
	Anthropic areas:  Degraded non-vegetated areas	Urban Green areas
	Sports and leisure facilities	
	Agricultural areas:  Arable land	Permanent crops
nd Cover	Natural and semi-natural areas  Broad-leaved forest  Mixed forest	☐ Coniferous forest ☐ Scrub and or herbaceous vegetation
Land Use / Land Cover	Water bodies  Artificial water courses  Water courses	Lack of Water courses
1	Other:	Lack of water courses
	Territorial context  ☐ urban ☐ periurban ☐ rural	
	<b>Vegetation density</b>   < 30%	> 80%
Š	Urban facilities. urban furniture and a	ccessibility services
Recreation facilities	Playground for kids Area for sen	ior activities Sport facilities
ı fac	Enclosure Dog park	Kiosk
ation	Drinking fountain Lighting	Waste basket
cre	Bike rank Bench	
Re	Others:	
TOTAL VALUE: 1/1		
Weakne Low	accessibility	

Municipality of Cassano d'Adda (Province of Milano)

Survey n° 008

Date 22

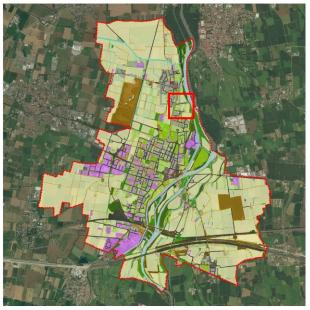
22/07/2017

Researcher

Silvia Ronchi

Area name

Area 8



Land use / Land Cover Scale 1:35.000



Ortofoto Scale 1:2.000



Photos

Address	Via Don Minzoni
Area (ha)	0.08 ha

AREA CHARACTERISTICS		
	Land Use / Land Cover	
Land Use / Land Cover	Anthropic areas:  Degraded non-vegetated areas Sports and leisure facilities	Urban Green areas
	Agricultural areas: ☐ Arable land	Permanent crops
	Natural and semi-natural areas  Broad-leaved forest  Mixed forest	☐ Coniferous forest ☐ Scrub and or herbaceous vegetation
	Water bodies  ☐ Artificial water courses ☐ Water courses  Other: ☐	Lack of Water courses
	Territorial context urban periurban rural  Vegetation density	
	30% 30-50% 50-80%	> 80%
Recreation facilities	Urban facilities. urban furniture and  ☐ Playground for kids ☐ Area for s ☐ Enclosure ☐ Dog park ☐ Drinking fountain ☐ Lighting ☐ Bike rank ☐ Bench ☐ Others:	enior activities Sport facilities
TOTAL VALUE: 0.8/1		
Weakne Low	esses v shading	

Municipality of Cassano d'Adda (Province of Milano)

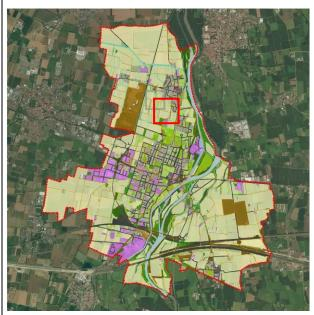
Survey n° 009

Date 22/07/2017

Researcher Silvia Ronchi

Area name

Area 9



Land use / Land Cover Scale 1:35.000



Ortofoto Scale 1:2.000



Photos (fonte: Google Street View)

Address	Via delle Vallette
Area (ha)	0.23 ha

AREA CHARACTERISTICS			
	Land Use / Land Cover		
Land Use / Land Cover	Anthropic areas:  Degraded non-vegetated areas  Sports and leisure facilities	Urban Green areas	
	Agricultural areas: Arable land	Permanent crops	
	Natural and semi-natural areas  Broad-leaved forest  Mixed forest	☐ Coniferous forest ☐ Scrub and or herbaceous vegetation	
	Water bodies  ☐ Artificial water courses ☐ Water courses  Other: ☐	Lack of Water courses	
	Territorial context urban periurban rural  Vegetation density	T. 0004	
	<pre>&lt; 30% 30-50% 50-80%</pre>	> 80%	
Recreation facilities		ior activities Sport facilities  Kiosk Waste basket	
TOTAL VALUE: 0.8/1			
Weakn	nesses w shading		

Municipality of Cassano d'Adda (Province of Milano)

Survey n° 010

Date

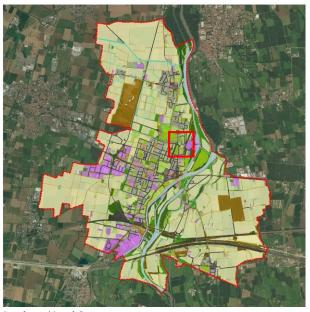
22/07/2017

Researcher

Silvia Ronchi

Area name

Area 10



Land use / Land Cover Scale 1:35.000



Ortofoto Scale 1:2.000



Photos (fonte: Google Mpas)

Address	Via Mazzini – via Sorelle Brambilla
Area (ha)	0.11 ha

AREA CHARACTERISTICS			
	Land Use / Land Cover		
Land Use / Land Cover	Anthropic areas: Degraded non-vegetate Sports and leisure facili		Urban Green areas
	Agricultural areas: Arable land		Permanent crops
	Natural and semi-natural o Broad-leaved forest Mixed forest	areas	☐ Coniferous forest ☐ Scrub and or herbaceous vegetation
	Water bodies  ☐ Artificial water courses ☐ Water courses  Other: ☐		Lack of Water courses
	Territorial context urban periurban  Vegetation density	rural	
	< 30% 30-50%	50-80%	> 80%
Recreation facilities	Urban facilities. urban fu	Area for sen	nior activities Sport facilities
on fa	Enclosure	☐ Dog park	∐ Kiosk Waste basket
reatio	Drinking fountain Bike rank	Lighting Bench	waste basket
Reci	Others:		
TOTAL	VALUE: 0.7/1		
Weaknesses  ■ Low shading			

Municipality of Cassano d'Adda (Province of Milano)

Survey n°

011

Date

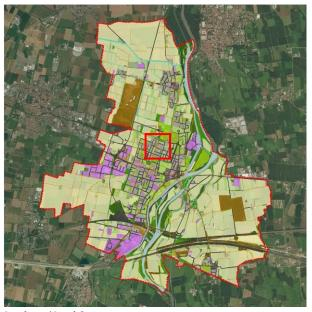
22/07/2017

Researcher

Silvia Ronchi

Area name

Area 11



Land use / Land Cover Scale 1:35.000



Ortofoto Scale 1:3.000



Photos (fonte: Google Street View)

Address	Via Gioberti – via Generale C.A. Dalla Chiesa
Area (ha)	1.22 ha

AREA CHARACTERISTICS			
	Land Use / Land Cover		
Land Use / Land Cover	Anthropic areas:  Degraded non-vegetated areas  Sports and leisure facilities	Urban Green areas	
	Agricultural areas: Arable land	Permanent crops	
	Natural and semi-natural areas  Broad-leaved forest  Mixed forest	☐ Coniferous forest ☐ Scrub and or herbaceous vegetation	
	Water bodies  ☐ Artificial water courses ☐ Water courses  Other: ☐	Lack of Water courses	
	Territorial context urban periurban rural  Vegetation density	T. 000/	
	< 30%   30-50%   50-80%   Urban facilities. urban furniture and ac	> 80%	
Recreation facilities	_	ior activities Sport facilities  Kiosk Waste basket	
	Others:		
TOTAL VALUE: 0.7/1			
Weaknesses ■ Not use for recreation activities but as pedestrian path			

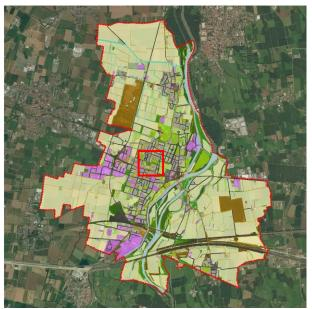
Municipality of Cassano d'Adda (Province of Milano)

Survey n° 012

Date 22/07/2017

Researcher Silvia Ronchi

Area name Area 12



Land use / Land Cover Scale 1:35.000



Ortofoto Scale 1:2.000



Photos

Address	Via Gioberti – via Generale C.A. Dalla Chiesa
Area (ha)	0.15 ha

AREA CHARACTERISTICS		
Land Use / Land Cover		Land Use / Land Cover  Anthropic areas:  Degraded non-vegetated areas  Urban Green areas  Sports and leisure facilities
		Agricultural areas:  Arable land Permanent crops
		Natural and semi-natural areas  Broad-leaved forest  Coniferous forest  Scrub and or herbaceous vegetation
		Water bodies  ☐ Artificial water courses  ☐ Water courses  ☐ Lack of Water courses  Other: ☐
		Territorial context  □ urban □ periurban □ rural  Vegetation density □ < 30% □ 30-50% □ 50-80% □ > 80%
Recreation facilities		Urban facilities. urban furniture and accessibility services  Playground for kids Area for senior activities Sport facilities  Enclosure Dog park Kiosk  Drinking fountain Lighting Waste basket  Bike rank Bench  Others:
TOTAL VALUE: 0.7/1 Weaknesses		
<ul><li>Limited accessibility (locked-lot)</li><li>Hidden and not visible position</li></ul>		

Municipality of Cassano d'Adda (Province of Milano)

Survey n°

013

Date

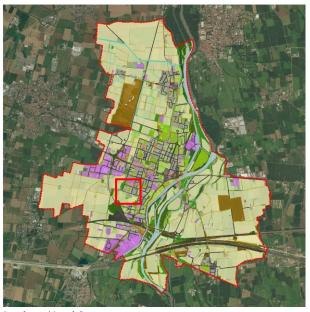
22/07/2017

Researcher

Silvia Ronchi

Area name

Area 13




Land use / Land Cover Scale 1:35.000



Ortofoto Scale 1:2.000





AREA CHARACTERISTICS		
	Land Use / Land Cover  Anthropic areas:  Degraded non-vegetated areas  Urban Green areas  Sports and leisure facilities	
	Agricultural areas:  Arable land Permanent crops	
Land Use / Land Cover	Natural and semi-natural areas  Broad-leaved forest Coniferous forest Scrub and or herbaceous vegetation	
	Water bodies  Artificial water courses  Uack of Water courses	
	Other:	
	Territorial context urban periurban rural	
	Vegetation density         ■ < 30%	
S	Urban facilities. urban furniture and accessibility services	
Recreation facilities	Playground for kids Area for senior activities Sport facilities	
ı fac	Enclosure Dog park Kiosk	
atior	Drinking fountain Lighting Waste basket	
cre	Bike rank Bench	
<b>%</b>	Others:	
TOTAL VALUE: 0.8/1		
<ul> <li>Weaknesses</li> <li>Limited accessibility (locked-lot)</li> <li>Lack of public lighting</li> <li>Low shading</li> </ul>		

Municipality of Cassano d'Adda (Province of Milano)

Survey n°

014

Date

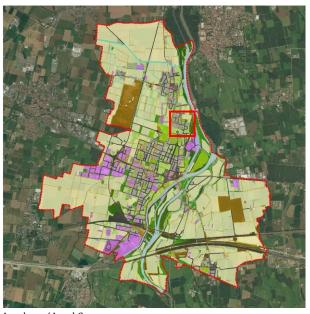
22/07/2017

Researcher

Silvia Ronchi

Area name

Area 14



Land use / Land Cover Scale 1:35.000



Ortofoto Scale 1:2.000



Photos
--------

Address	Via Salvo D'Acquisto
Area (ha)	0.08 ha

AREA CHARACTERISTICS			
	Land Use / Land Cover		
Land Use / Land Cover	Anthropic areas:  Degraded non-vegetated areas Sports and leisure facilities	Urban Green areas	
	Agricultural areas: Arable land	Permanent crops	
	Natural and semi-natural areas ☐ Broad-leaved forest ☐ Mixed forest	☐ Coniferous forest ☐ Scrub and or herbaceous vegetation	
	Water bodies  ☐ Artificial water courses ☐ Water courses  Other: ☐	Lack of Water courses	
	Territorial context urban periurban rural Vegetation density	ov. 🗖 ooov	
	< 30%   30-50%   50-80   Urban facilities. urban furniture		
Recreation facilities		or senior activities Sport facilities ark Kiosk ing Waste basket	
R	Others:		
TOTAL VALUE: 0.6/1			
Weaknesses ■ Limited use for recreation activities			

Municipality of Cassano d'Adda (Province of Milano)

Survey n°

015

Date

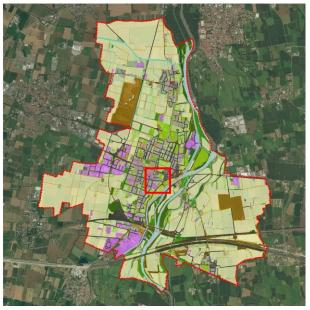
22/07/2017

Researcher

Silvia Ronchi

Area name

Area 15



Land use / Land Cover Scale 1:35.000



Ortofoto Scale 1:2.000



Photos (fonte: Google Street View)

Address	Via Leonardo da Vinci – via Q. di Vona
Area (ha)	0.12 ha

AREA CHARACTERISTICS				
	Land Use / Land Cover			
Land Use / Land Cover	Anthropic areas:  Degraded non-vegetated areas	Urban Green areas		
	Sports and leisure facilities	_		
	<i>Agricultural areas:</i> ☐ Arable land	Permanent crops		
	Natural and semi-natural areas  Broad-leaved forest  Mixed forest	☐ Coniferous forest ☐ Scrub and or herbaceous vegetation		
	Water bodies  ☐ Artificial water courses ☐ Water courses	Lack of Water courses		
	Other:  Territorial context	<del></del>		
	urban periurban rura	l		
	<b>Vegetation density</b>	0%		
S	Urban facilities. urban furniture	and accessibility services		
ilitie	Playground for kids Area	for senior activities Sport facilities		
Recreation facilities	<del>-</del> -	park Kiosk		
		ting Waste basket		
	Bike rank Ben	ch		
	Others:			
TOTAL VALUE: 0.7/1				
Weaknesses ■ Not use for recreation activities but as pedestrian path				

Municipality of Cassano d'Adda (Province of Milano)

Survey n°

016

Date

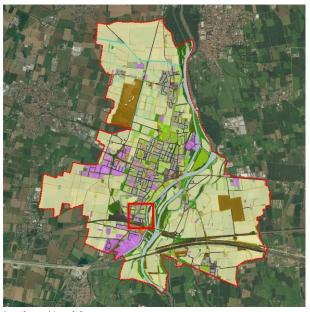
22/07/2017

Researcher

Silvia Ronchi

Area name

Area 16




Land use / Land Cover Scale 1:35.000



Ortofoto Scale 1:2.000







AREA CHARACTERISTICS				
	Land Use / Land Cover			
Land Use / Land Cover	Anthropic areas: ☐ Degraded non-vegetate ☐ Sports and leisure facili		Urban Green areas	
	Agricultural areas: ☐ Arable land		Permanent crops	
	Natural and semi-natural a ☐ Broad-leaved forest ☐ Mixed forest	ıreas	☐ Coniferous forest ☐ Scrub and or herbaceous vegetation	
	Water bodies  ☐ Artificial water courses ☐ Water courses  Other: ☐		Lack of Water courses	
	Territorial context urban periurban Vegetation density	rural		
	< 30% 30-50%	50-80%	> 80%	
S	Urban facilities. urban fu	rniture and a	ccessibility services	
ilitie	Playground for kids	Area for se	nior activities Sport facilities	
n fac	Enclosure	Dog park	Kiosk	
Recreation facilities	Drinking fountain	Lighting	Waste basket	
	Bike rank Others:	Bench		
	others.			
TOTAL VALUE: 0.8/1				
Weaknesses ■ Decentralized position from the city center				

Municipality of Cassano d'Adda (Province of Milano)

Survey n°

017

Date

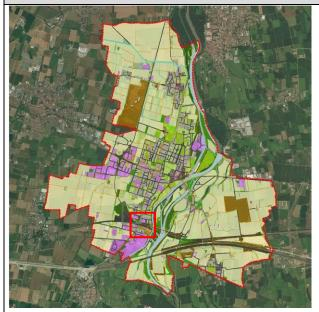
22/07/2017

Researcher

Silvia Ronchi

Area name

Area 17



Land use / Land Cover Scale 1:35.000



Scale 1:2.000



Photos



Address	Via Magellano – Via Rimembranze
Area (ha)	0.38 ha

AREA CHARACTERISTICS				
	Land Use / Land Cover			
Land Use / Land Cover	Anthropic areas:  Degraded non-vegetated areas	Urban Green areas		
	Sports and leisure facilities	_		
	Agricultural areas: ☐ Arable land	Permanent crops		
	Natural and semi-natural areas  Broad-leaved forest	Coniferous forest		
	Mixed forest	Scrub and or herbaceous vegetation		
	Water bodies  ☐ Artificial water courses ☐ Water courses	Lack of Water courses		
	Other: 🗌			
	<b>Territorial context</b> ☐ urban ☐ periurban ☐ rural			
	<b>Vegetation density ■</b> < 30%  30-50%  50-80%	> 80%		
70	Urban facilities. urban furniture and a	ccessibility services		
ilitie	Playground for kids Area for ser	nior activities Sport facilities		
n fac	Enclosure Dog park	Kiosk		
atio	Drinking fountain Lighting	Waste basket		
Recreation facilities	Bike rank Bench			
	Others:			
TOTAL VALUE: 0.8/1				
Weaknesses ■ Decentralized position from the city center				
Hidden and not visible position				