

Management and restoration of **Mediterranean wetlands** to provide ecosystem services and other benefits.

Nature-based Solutions in the former saltworks of the Camargue

L. Segura, Tour du Valat **M. Thibault, Tour du Valat**







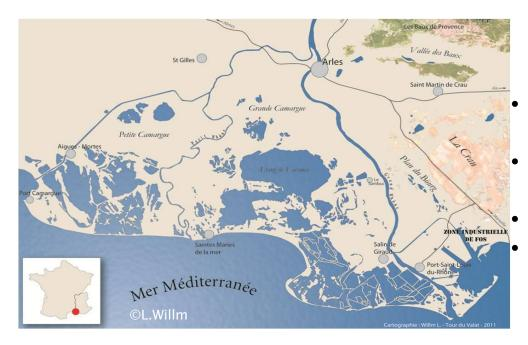
Content




- The Camargue
- Flood risks
- Our site: the former saltworks
- New management: A Nature-based Solution restoration strategy
- Ecosystem services & economic benefits
- Conclusions



The Camargue : a human shaped delta



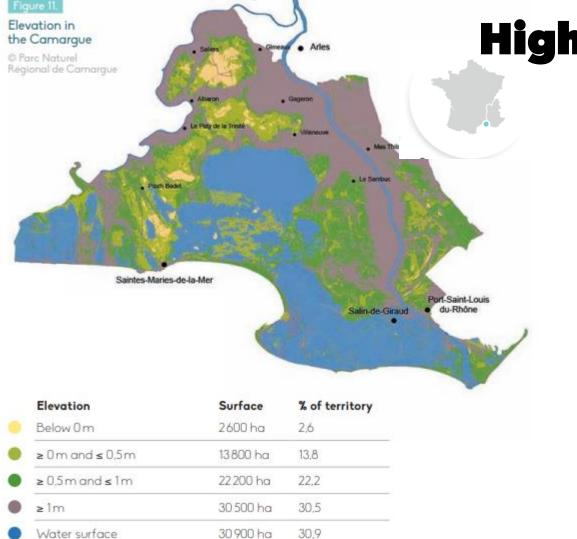
Lagoon system disconnected from the Rhône river Water pumped out of the Rhône river Agriculture and bull farming Very important area for migratory birds







Like many other Mediterranean coastal ecosystems:



High vulnerability to sea level rise

• 70% of the Camargue < 1m

• European Space Agency: Elevation of 2m in 2100



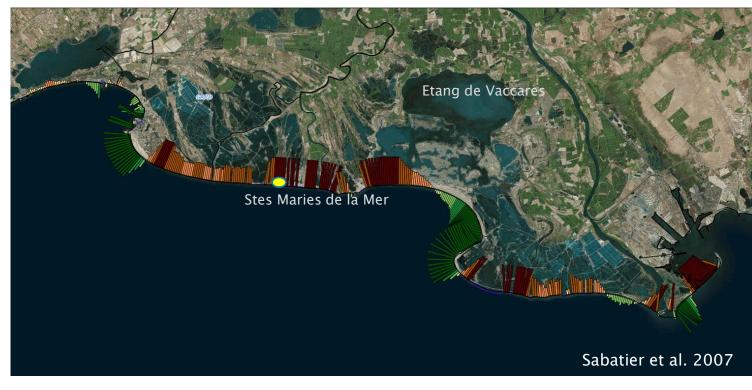
With a Dynamic shoreline

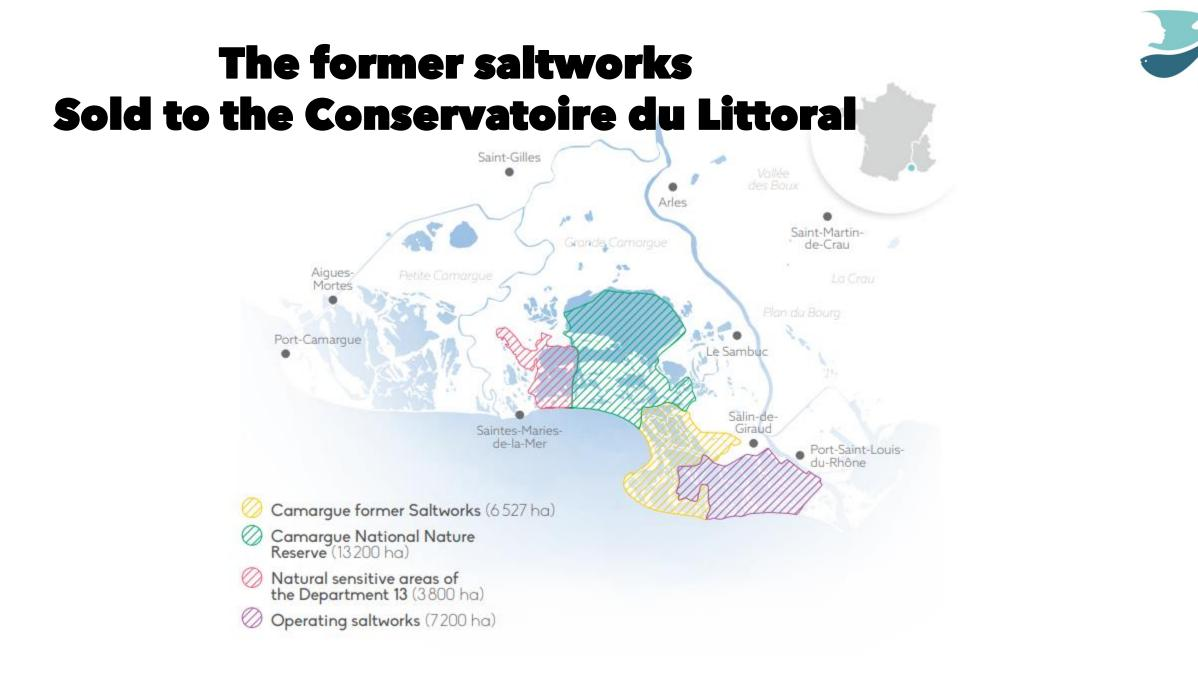
•A naturally dynamic shoreline

• Highly artificialized to protect against coastal



geographic data at sea and on the coast: coastline and risks



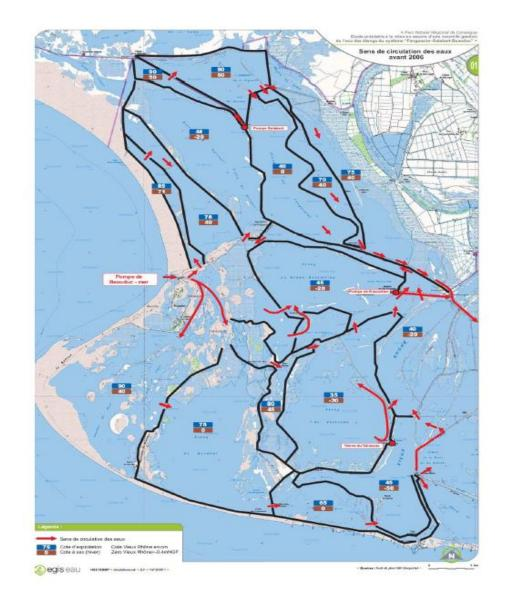


Tour du Valat



But ... After 50 years of salt exploitation

- highly controlled water levels and salinity in each pond
- high water levels in summer and low water levels in winter
- simplified aquatic communities as a result of high salinities
- disconnection between the ponds, the Rhône river and the sea



What to do?



Identification of CHALLENGES

Environmental

- 1. Sea level rise: habitat transformation
- 2. Oversalinization of the lagoons .
- Disruption of the life cycle of aquatic species

3. Loss of Salicornia scrubs and other salt marshes

Social

Valat

- **1. Sea level rise:** Protection of people and properties in surrounding areas
- 2. Engage the local population and stakeholders that are used to the saltworks
- 3. Accessibility to the site
- 4. Exploitation of natural resources (hunting and fishing)

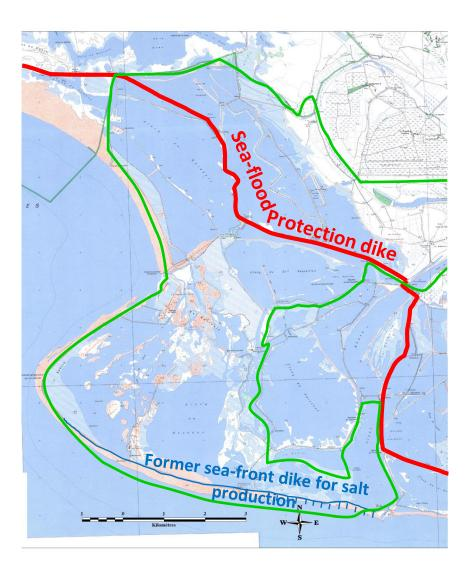
Economic

- 1. Coastal erosion (dikes)
- 2. Management of sea flooding risk

3. Hydraulic management of the former saltworks

Main challenge: Sea level rise

Option 1) Grey infrastructure



repair the sea front dike to limit the phenomena of erosion and marine submersion





Tour du Valat


Option 2) a hybrid solution = Grey + NbS

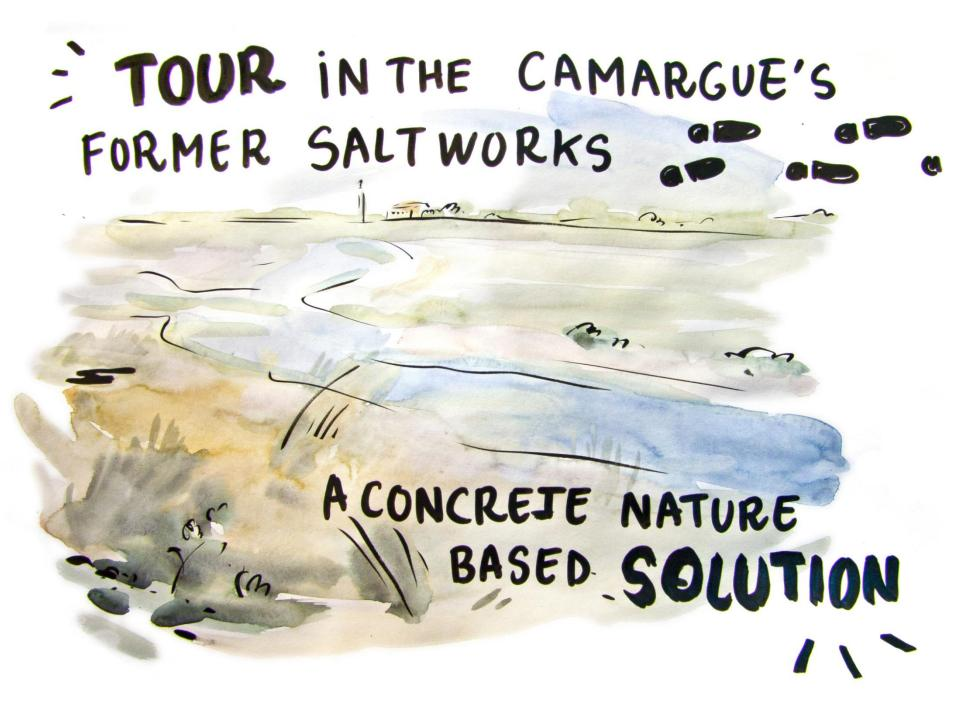


Renaturalize the former saltworks so

that the site can act as a buffer zone during submersion events and provide natural means of adapting to variations of the coastline.

Keep the protection of the existing internal dike and abandon the front sea dike





Flore Vigneron





https://vimeo.com/255004511





Management decision: Option 2) Ecological and hydrological restoration

intervention

+

Monitoring & research

+++

+++

+++

- +++ **1** Restore a more natural hydrological functioning
 - **2 Restore the natural ecosystems** characteristic of coastal lagoons and sandy coastlines, including dunes, salt steppes and saltmarshes.
- ++ **3** Maintain or increase the carrying capacity for breeding colonial water birds.
- +++ **4** Implement adaptive management to sea-level rise, including controlled +++ coastal retreat in areas affected by erosion.
- +++ 5 Contribute to sustainable development, including green tourism and +++ recreational activities.



Restore a hydrologi functionin









- LIFE+ MC-SALT (2012-2016)
- Partnership with WWF-France (2014-2020)
- « Reconnections » projects supported by Agence de l'Eau and Region Sud(2017-2019)



21





Ministère de l'Écoloc

Channel dredging



How to support a Nature -based Solution?



NbS Actions

1) Identify the Societal challenges

2) Recognize the solution through Ecosystem -based approaches

3) Holistic analysis
to engage the
stakeholders:
Evaluation of
biodiversity and
human well being
effects, so called
ecosystem services





2 Ecosystem-based approach

"In a changing climate, wetlands can play a significant role as buffer zones. They are real "sponges", stocking water during beavy rain, which is then available during periods of drought. They can thereby regulate the high variability in precipitation, which our dams and dikes cannot address anymore", Jean Jalbert, General Director, Tour du Valat, Camargue, France.





Biodiversity habitat recovery

 Bare ground is recolonized by halophilous vegetation



- Increased number and diversity of wintering ducks
- Migrant shorebirds have increased in winter and spring but decreased in summer and autumn
- Some breeding colonial waterbirds have increased
- The function of fish nursery is slowly recovering and migration by Eel is restored





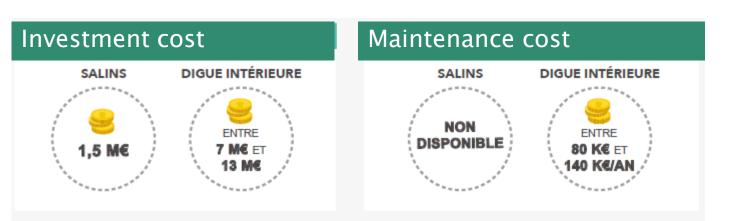
© F. Leborne

3 Evaluation: Economic evaluation

Option 1: Grey infrastructure



Option 2: Hybrid NbS



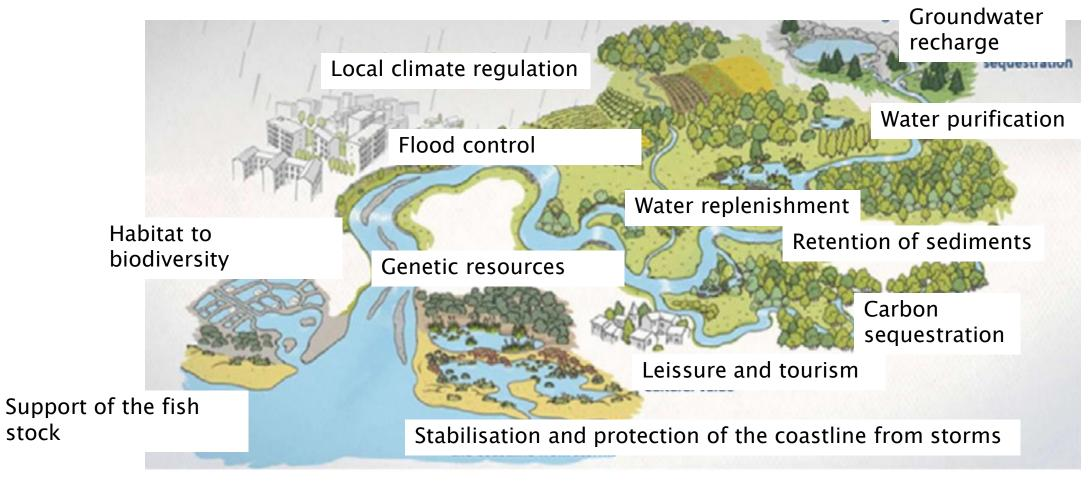
Benefits associated

Protection against erosion and coastal flood Ecosystem services!!!

21

Which ecosystem services?

3 ECOSYSTEM SERVICES



Source: Adapted from an illustration by the Water Agency Rhône Mediterranee Corse



These services are enjoyed by the inhabitants and tourists







Conclusion

- The former saltworks of the Camargue become a buffer zone, providing a space for water
- Creation of an ecological corridor
- Habitats are recovering: Natural processes do much



A unique open sky laboratory for coastal protection Nature based Solutions


Key challenges

- Socially accompanying the change and evolution of perceptions at the local level
- Monitor, quantify and consider the possible futures of a fast-evoluting site



```
Photo M. Thibault
```

 Reconciling issues related to the rewilding process, freedom for public access, and risk management, to meet the expectations of local economic development




Adviced publications



0







Publication data: October 2019 Wetlands in a warming world: Why the Mediterranean needs nature-based solutions Media kit